#### **Jeppson Lane Detention Basin**

**Application to Washoe County for a:** 

#### Special Use Permit for Grading

Prepared by:



John F. Krmpotic, AICP KLS Planning & Design Group 1 East 1st St, Suite 1400 Reno, Nevada 89501



Robert Gelu, P.E. General Manager of Development Summit Engineering Corporation 5405 Mae Anne Avenue Reno, NV 89523

#### Prepared for:

Thomas H. Warley
D.R. Horton
Land Development Manager – Reno
5588 Longley Lane
Reno, NV 89511



May 15, 2018

#### **Table of Contents**

_ `	
Property Location1	
Purpose for the request1	
Figure 1 - Vicinity Map2	
Figure 2 - Detention Area Site Plan3	
Figure 3 - Current Washoe County Zoning4	
Figure 4 - WC Master Plan5	
Significant Hydrologic Resources6	
Civil Engineering Plan Set (4 sheets in 8.5 x 11)8	-11

#### **Appendix**

#### **Application Materials**

WC Development Application

**Property Owner Affidavit** 

Special Use Permit Application

WC Fee Sheet

WC Treasurer (Payment Records – 1 sheet)

WC Assessors Map

**Preliminary Title Report** 

Hydrology Report (DEW Hydrology – December 7, 2017)

Geotechnical Investigation (Wood Rodgers – January 2, 2018)

#### **Pockets**

Civil Engineering Plan Set (Full size)

- Title Sheet
- Existing Conditions
- Site & Grading Permit
- Cross Sections

#### **Project Request -** This application includes the following request:

 A request for a Special Use Permit to allow construction of an offsite detention area for development of an abutting parcel known as the Autumn Wood single family project. This is required per Article 110.438.35 (a) Major Grading Permits 1) Grading on slopes of less than 15% (i) grading of an area of 1 or more acres on parcel less than 6 acres in size; and (ii) Volume (A) excavation of 5,000 cubic yards or more for material that is intended to be permanently located on the project site.

#### **Property Location**

The site is located adjacent to Jeppson Lane (a private street owned by the same owner) but will be accessed from the Autumn Wood site with a planned street connection. The detention area will be located in the general area of Whites Creek that crosses the property at the north end. This is located on APN 162-010-31, a 5.83-acre parcel.

#### **Purpose for the Request**

The SUP is needed to provide a permanent solution to the offsite overland sheet flow drainage on both parcels, and adjacent parcels to the east, and any increase in flows upon development of the two parcels. The SUP is triggered because the detention area is:

- a) Grading of a 5.83-acre site (SUP trigger is 1+ acre); and
- b) Excavation of the detention area is a total of 28,000 yds<sup>3</sup> (SUP trigger is 5,000 yds<sup>3</sup>)

The basic intent for this SUP is to create a way to cut-off and capture the flood waters from a major storm event that will otherwise sheet flow over the Autumn Wood project area and the adjacent properties downstream to the East and Northeast towards Virginia Street. The proposed cut-off channel (see Figure 2) is a small concrete channel that diverts the water toward the proposed detention ponds. The need for this cut-off concept is because a branch of White Creek is not able to contain all of the water within the creek during a major storm event (100 year).

The biggest benefit in doing this is to minimize the potential for flooding some properties in the case of a 100-year flood event. Those include the Autumn Wood site, future development of the proposed site and properties east of Jeppson Lane.



Figure 1 - Vicinity Map



Figure 2 – Detention Area Site Plan

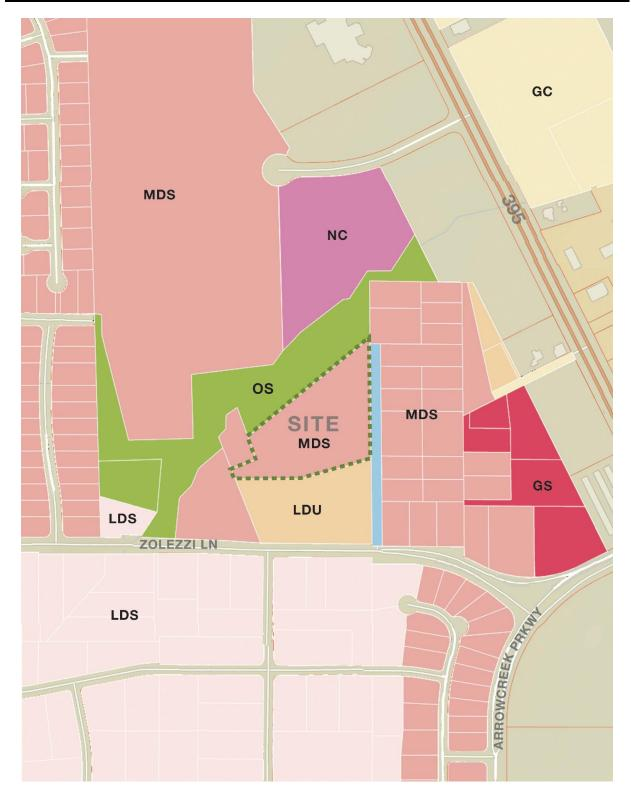


Figure 3 – WC Zoning

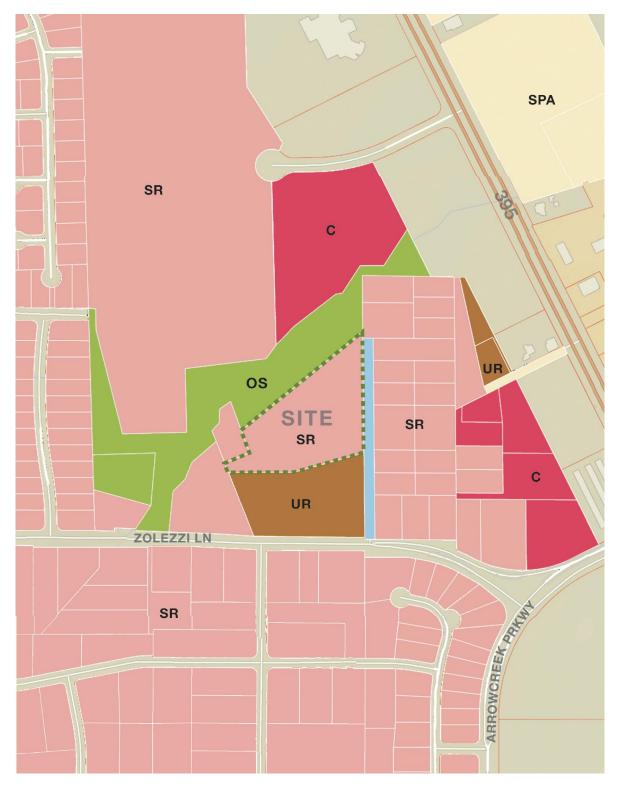


Figure 4 – WC Master Plan

#### **Article 418: Significant Hydrologic Resources**

Section 110.418.30 Special Review Considerations. In addition to the findings required by Article 810, Special Use Permits, prior to approving an application for development in the critical stream zone buffer area or the sensitive stream zone buffer area, the record at the Board of Adjustment shall demonstrate that the following special review considerations are addressed:

#### a) Conservation of topsoil

Topsoil will be reused on site and on the adjacent site Autumn Wood in the landscape areas. The intent is to re-use all of the top soli that is generated on the developed site.

#### b) Protection of surface water quality

During excavation, a Storm Water Pollution Prevention Permit will be in place to ensure that no untreated construction runoff can escape the site and migrate toward the creek. The duration of the excavation work will be kept to a minimum with consideration of weather and circumstances out of the control of the home builder. After construction the detention basins will hold water for a short time which will allow for some infiltration into the existing pervious soil, which will improve water quality.

#### c) Conservation of natural vegetation, wildlife habitats and fisheries.

The entire area will be revegetated using native seeds. There is no known wildlife habitat area established on site with exception of birds. This will be minimally impacted by the work performed in the buffer zone of the sensitive stream area. There is no work to be performed in the critical stream zone buffer area, therefore, fish habitat will not be impacted.

#### d) Control of Erosion

Erosion control plans and structures will be implemented during and after excavation. There are only cuts in the flood zone and in the sensitive stream buffer area, therefore the creek will not be directly impacted by the earthwork during or after construction.

#### e) Control of drainage and sedimentation

The primary purpose of the SUP is to improve and control drainage in case of a major storm event which will protect the properties to the east of the subject parcel from sheet flow flooding. This design effort is to collect that water in a channel and cut-off and direct it to the basins. Sedimentation will be controlled in the detention basins.

#### f) Provision for restoration of the project site to predevelopment conditions

As shown on the grading plan and the landscape plan the vast majority of the area will be revegetated and restored to predevelopment conditions. The post development condition should be better than the predevelopment condition as the selection of plant material in the seed mix is healthier and preferred to existing which includes some weeds.

#### g) Provision of a bonding program to secure performance of requirements imposed

A performance bond will be provided with the improvement plans for the adjacent Autumn Wood subdivision, under which the basins will be constructed. This will obviously be reviewed and approved by staff and must meet Washoe County criteria.

### h) Preservation of the hydrologic resources, character of the area and other conditions as necessary

The detention basins can improve the hydrologic resources by infiltrating a small amount of the storm water in the existing pervious soils. The character of the area will remain essentially unchanged as it is located an area by the creek that is not easily accessed by the public. It appears responsible to say there will not be a change in the character of the area and there will be a preservation and net enhancement in the hydrologic resource.

# OWNER / DEVELOPER

# **GRADING SPECIAL USE JEPPSON LANE DETENTION BASIN PERMIT PLANS** FOR

D.R. HORTON 5588 LONGLEY LANE RENO, NV 89511 (775) 683-9030

# WASHOE CO.

ABBREVIATIONS

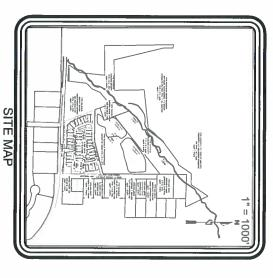
SPHALTIC CONCRETE

# 

CATCH BASIN CLUSTER BOX UNIT CENTERLINE BEGIN CURVE
BOTTOM OF FOOTING
BEGIN VERTICAL CURVE
BOTTOM OF WALL

LEVATION IND OF CURVE ND OF VERTICAL CURVE

# VICINITY MAP



CURVE DELTA

OBERT GELU

VERTICAL CURVE

STORM DRAIN TOP OF BACK OF CURB TOP OF CURB

SANITARY SEWER

DIUS POINT

NFORCED CONCRETE PIPE

SHT OF WAY

CONS. CONS.

MANHOLE
PAD ELEVATION
POINT OF INTERSECTION
POINT OF REVERSE CURVATURE
POLYMNYL CHLORIDE PIPE

PUBLIC UTILITY EASEMENT PROPERTY LINE O-YEAR STORM FLOW TOWN YEAR STORM FLOW

GRADE BREAK
HIGH POINT
INVERT ELEVATION
LINEAR FEET
LOW POINT

EDGE OF PAVEMENT FINISHED FLOOR FRONT FACE OF CURB FINISHED GRADE FIRE HYDRANT

#### GRADING SPECIAL USE PERMIT FOR JEPPSON LANE DETENTION BASIN TITLE SHEET

SCALE: N.T.S

SUMMIT ENGINEERING CORPORATION 5405 MAE ANNE AVENUE, RENO, NV. 89523 MAY-PHONE: (775) 747-8550 FAX: (775) 747-8559

ENGINEER

NEVADA

SITE DATA 162-010-31

APN:
ADDRESS: NA
ADDRESS: VIA
ADDRESS: VIA
ADDRESS: VIA
SIA ACRES
SOUTHWEST TRUCKEE MEADOWS
AREA PLAN: SUBURBAN RESIDENTAL
AREA PLAN: SOUTHWEST TRUCKEE MEADOWS

SHEET INDEX

....TITLE SHEET
....EXISTING CONDITIONS
....SITE AND GRADING PLAN
.....CROSS SECTIONS

BASIS OF BEARINGS

NORTH AMERICAN DATIM OF 1933 (NADB3), NEYADA STATE PLANE COORDINATE SYSTEM, WEST ZONE AND USING A COMBINED CHID TO-GROUND SCALE FACTOR OF 1,000197939 TO SCALE FIHE STATE PLANE GRID COORDINATES TO GROUND.

GROUND COORDINATES AT THIS SITE ARE 0,16 FOOT GREATER IN NORTHHNG AND 0,14 LESSER IN EASTING THAN COORDINATES DETERMINED USING THE WASHOC COUNTY PUBLISHED BY ADD 1,4 THOSE TO ARE 1,717 J. 1935. ORTH AND 119" of 1,713.0310" WEST FOR REGIONAL GPS WASTON CORT ON CONTROL OF 19" STY 1,935.25" (NORTH AND 119" of 1,713.0310" WEST FOR REGIONAL GPS CORT WSZOLEZZI" (WASHOC COUNTY IDENTIFIER S625M01279).

# BASIS OF ELEVATION

NORTH AMERICAN VERTICAL DATUM OF 1988 (NAVDSB) AND HOLDING THE CITY OF RENO MARCH 2017 PUBLISHED ELEVATION OF 4513 46 FEET FOR CITY OF RENO BENCHMARK 2208, A 11/2 INCH STEEL CAP IN THE TOP OF THE CURB, MEAR THE SOUTHERLY CURB RELIGIAN ON SOUTH VIRGUNA STREET AT THE SOUTHWEST OF THE INTERSECTION WITH HOLCOMB LANE

# SPECIFICATIONS

ALL CONSTRUCTION SHALL CONFORM TO THE LATEST EDITION OF THE STANDARD SPECIFICATIONS FOR PUBLIC WORKS CONSTRUCTION SPONSORED, AND DISTRIBUTED BY REIN, SPARKS, AND WASHOE COUNTY, AS WELL AS TO THE RECOMMENDATIONS ESTABLISHED BY THE SOILS INVESTIGATION OF THIS SITE DATED JANUARY 4, 2007, AND THE GEOFECHICAL DESIGN UPDATE REPORTS DATED JUNE 19, 2017 AND OCTOBER 04, 2017.

Copyright SUMMIT ENG 2018

OF

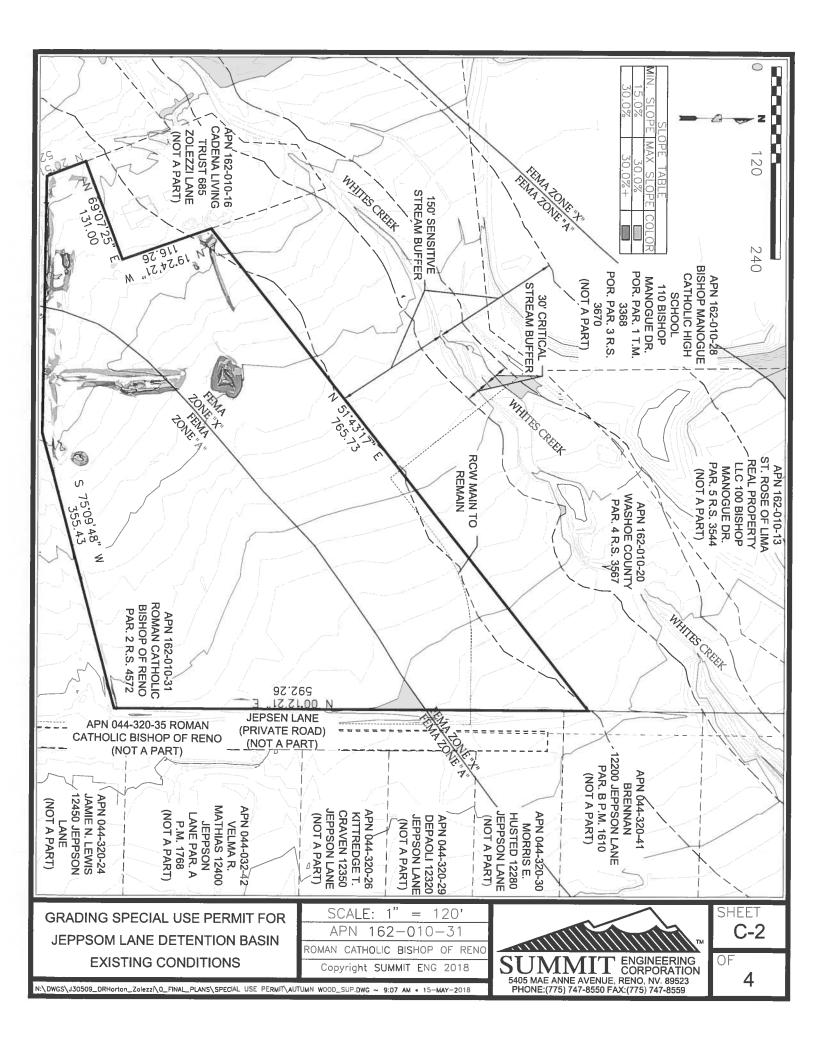
SHEET

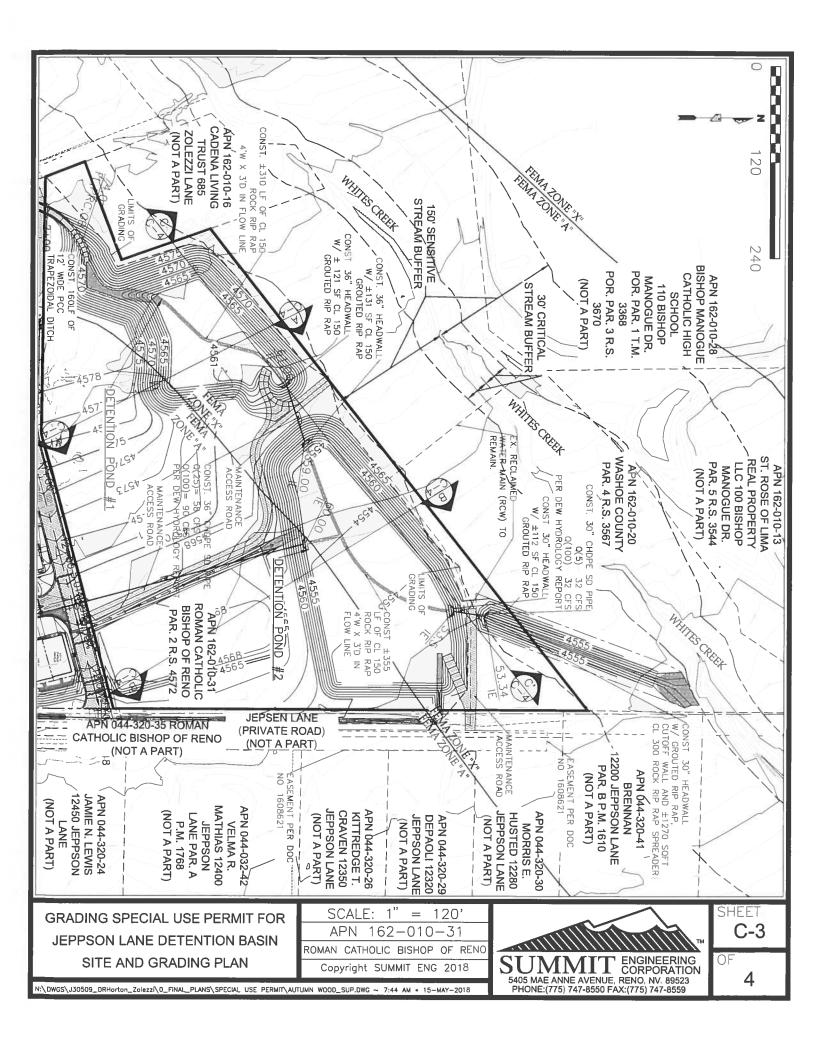
4

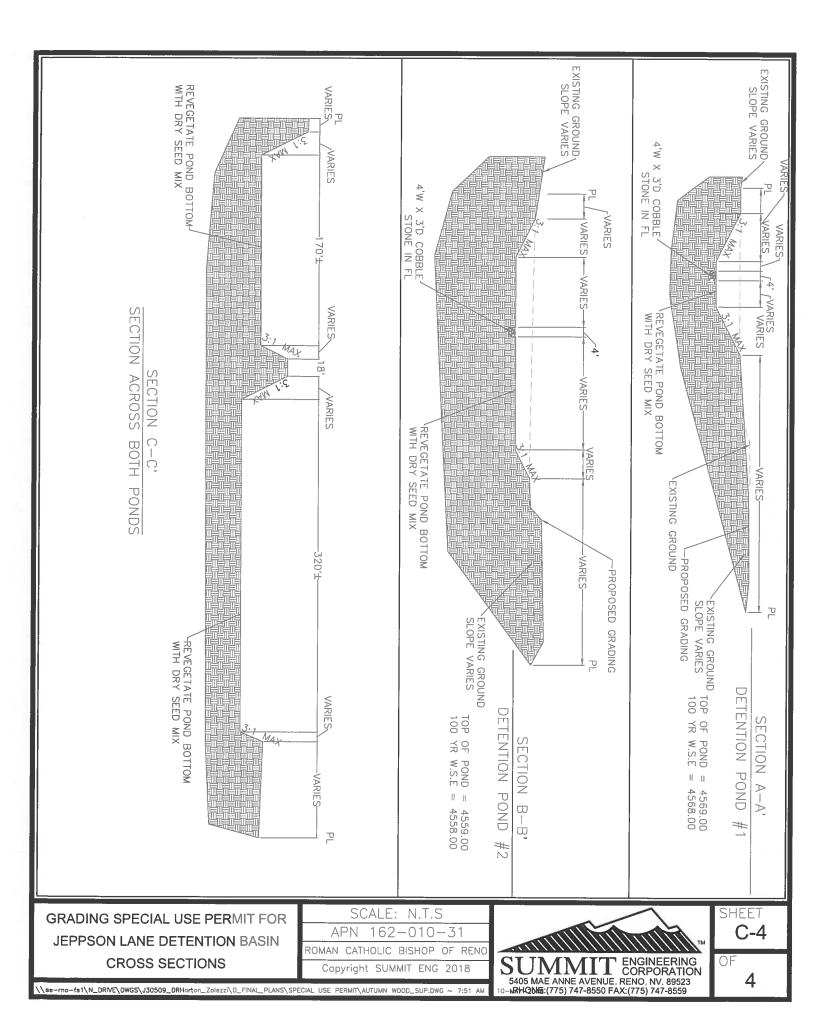
se-rno-fa1\N\_DRIVE\DWGS\J30509\_DRHorton\_Zolezzi\0\_FINAL

THESSE PLANS (SHEETIS C+1 OP 4 AND C-4 OP 4 HAVE BEEN FREEZARED IN ACCORDANCE WITH ACCEPTED BUSINEESUNG PROCEDURES AND GUIDELINES, AND ARE IN SUBSTANTIAL COMPLIANCE WITH APPLICABLE STATUTES, LOCAL ORBINANCES, AND STATE AND LOCAL CODES. IN THE EVENT OF COMPLICT AND STATE AND LOCAL CODES. IN THE EVENT OF COMPLICT

ENGINEER'S STATEMENT







#### **Washoe County Development Application**

#### **Project Information**

Project Name (commercial/industrial projects only):

Jeppson Lane Reno Detention Basin

Project Description: A SUP for grading to create an offsite detention basin for the adjacent parcel.

Project Address: No Address at this time

Project Area (acres or square feet): 5.83 acres

#### **Location Information**

Project Location (with point of reference to major cross streets AND area locator):

The 5.83 acre site is located on Jeppson Lane (private street) just north of Zolezzi Lane and west of the intersection with Arrowcreek Parkway

Assessor's Parcel No(s):	Parcel Acreage:	Assessor's Parcel No(s):	Parcel Acreage:
162-010-31	5.83 acres		

Section(s)/Township/Range: 30 T18 R20

Indicate any previous Washoe County approvals associated with this application:

Case Nos. Not Known

#### **Applicant Information**

Property Owner:	Professional Consultant:	
Name: DR Horton, Inc	Name: KLS Planning & Design	
Address: 5588 Longley Lane	Address: 1 East 1st St, Suite 1400	
Reno, NV Zip: 89511	Reno, NV Zip: 89501	
Phone: 775 856 8423 Fax: N/A	Phone: 852-7606 Fax: 852-7609	
Email: THWarley@drhorton.com	Email: : johnk@klsdesigngroup.com	
Cell: 775-225-9283 Other: N/A	Cell: 857-7710 Other: N/A	
Contact Person: Tom Warley	Contact Person: John F. Krmpotic, AICP	
Applicant/Developer:	Other Persons to be Contacted:	
Name: D.R. Horton, Inc	Name: Summit Engineering Corporation	
Address: : 5588 Longley Lane	Address: 5405 Mae Anne Ave	
Reno, Nv 89511	Reno, NV Zip: 89523	
Phone: 856-8423 Fax: 844 -566-3365	Phone: 775-747-8550 Fax: N/A	
Email: THWarley@drhorton.com	Email: robert@summitnv.com	
Cell: 775 225-9283 Other: N/A	Cell: 775-560-6125 Other: N/A	
Contact Person: Tom Warley	Contact Person: Robert Gelu, P.E.	
For Office Use Only		

#### For Office Use Only

	Date Received:	Initial:	Planning Area:
County Commission District:			
	CAB(s):		Land Use Designation(s):

#### **Owner Affidavit**

Pro	Project Name: Jeppson Lane Detention Basin		
	Application Type		
	Abandonment (AB)		Final Map Certificate of Amendment (CA)
	Administrative Permit (AP)		Final Map Major/Minor Amendment
	Agricultural Exemption Land Division		Final Subdivision Map/Const Plan Review
	(AELD)		·
	Amendment of Conditions of Approval		Parcel Map Waiver (PM)
	Boundary Line Adjustment (BL)		Reversion to Acreage (RA)
	Cooperative Plan Amendment (CP)		Special Use Permit (SB/SW) ☐ with EIS/EA
	Comprehensive Plan Amendment		Specific Plan (SP)
	☐ Land Use Designation Change		Tentative Map of Div into Large Parcels (DL)
	☐ Text Change		Tentative Parcel Map (PM)
	Design Review Committee Submittal (DRC)		Tentative Subdivision Map (TM)
	Development Agreement (DA)		Hillside Development
$\vdash$	Development Code Amendment (DC)		<ul><li>Significant Hydrologic Resource</li><li>Common Open Space Development</li></ul>
H	Ext of Time Requests (Approved Applications)		Variance (VA)
<u> </u>	Ext of Time Requests (Tent Subdivision Maps)	]	variance (VA)
The receipt of an application at the time of submittal does not imply the application complies with all requirements of the Washoe County Development Code, the Washoe County Comprehensive Plan or the applicable area plan, or that it is deemed complete and will be processed.  STATE OF NEVADA  )  COUNTY OF WASHOE  I,  being duly sworn, depose and say that I am an owner* of property involved in this petition and that the foregoing statements and answers herein contained and the information herewith submitted are in all respects complete, true and correct to the best of my knowledge and belief. I understand that no assurance or guarantee can be given by members of the Department of Community Development staff.  (A separate Affidavit must be provided by each property owner named in the title report.)  *Owner refers to the following: (Please mark appropriate box.)  Owner  Corporate Officer/Partner (Provide copy of record document indicating authority to sign.)  Power of Attorney (Provide copy of Power of Attorney.)  Owner Agent (Provide copy of record document indicating authority to agent.)  Property Agent (Provide copy of record document indicating authority to sign.)  Letter from Government Agency with Stewardship			
AddressSubscribed and sworn to before me this			SignedAddress(Notary Stamp)
Nota	ry Public in and for said county and state		

### **Property Owner Affidavit**

The receipt of this application at the time of submittal does not guarantee the application complies with all requirements of the Washos County Development Code, the Washos County Master Plan or the applicable area plan, the applicable regulatory zoning, or that the application is deemed complete and will be processed.  STATE OF NEVADA  COUNTY OF WASHOE  I,	Applicant Name: D.R. Horton, Inc.
COUNTY OF WASHOE	requirements of the Washoe County Development Code, the Washoe County Master Plan or the applicable area plan, the applicable regulatory zoning, or that the application is deemed complete and
(please print name)  being duly sworn, depose and say that I am the owner* of the property or properties involved in this application as listed below and that the foregoing statements and answers herein contained and the information herewith submitted are in all respects complete, true, and correct to the best of my knowledge and belief. I understand that no assurance or guarantee can be given by members of Planning and Building.  (A separate Affidavit must be provided by each property owner named in the title report.)  Assessor Parcel Number(s):  O44-320-48 and 162-010-31  Printed Name  Thomas H. Warley  Signed  Address 5588 Longley Lane, Reno, NV 89511  Subscribed and sworn to before me this  O45 Appointment Recorded in Westore County and state  My commission expires:  V19/72020  *Owner refers to the following: (Please mark appropriate box.)  Owner  Corporate Officer/Partner (Provide copy of record document indicating authority to sign.)  Power of Attorney (Provide copy of Power of Attorney.)	)
(please print name)  being duly sworn, depose and say that I am the owner* of the property or properties involved in this application as listed below and that the foregoing statements and answers herein contained and the information herewith submitted are in all respects complete, true, and correct to the best of my knowledge and belief. I understand that no assurance or guarantee can be given by members of Planning and Building.  (A separate Affidavit must be provided by each property owner named in the title report.)  Assessor Parcel Number(s):  O44-320-48 and 162-010-31  Printed Name  Thomas H. Warley  Signed  Address 5588 Longley Lane, Reno, NV 89511  Subscribed and sworn to before me this  O45 Appointment Recorded in Westore County and state  My commission expires:  V19/72020  *Owner refers to the following: (Please mark appropriate box.)  Owner  Corporate Officer/Partner (Provide copy of record document indicating authority to sign.)  Power of Attorney (Provide copy of Power of Attorney.)	Thomas H. Warley
application as listed below and that the foregoing statements and answers herein contained and the information herewith submitted are in all respects complete, true, and correct to the best of my knowledge and belief. I understand that no assurance or guarantee can be given by members of Planning and Building.  (A separate Affidavit must be provided by each property owner named in the title report.)  Assessor Parcel Number(s): 044-320-48 and 162-010-31  Printed Name Thomas H, Warley  Appointment Recorded in Weishee County No: 9-385522 - Expires January 19, 2020  Address 5588 Longley Lane, Reno, NV 89511  Subscribed and sworn to before me this day of April 2020  Notary Public First and for said county and state My commission expires: 114/12020  *Owner refers to the following: (Please mark appropriate box.)  Owner  Corporate Officer/Partner (Provide copy of record document indicating authority to sign.)  Power of Attorney (Provide copy of Power of Attorney.)	
Assessor Parcel Number(s):	application as listed below and that the foregoing statements and answers herein contained and the information herewith submitted are in all respects complete, true, and correct to the best of my knowledge and belief. I understand that no assurance or guarantee can be given by members of Planning and
TED S. BROWN Notary Public - State of Nevada Appointment Recorded in Weshoe County No: 9-38552 - Expires January 18, 2020  Address 5588 Longley Lane, Reno, NV 89511  Subscribed and sworn to before me this Address 5588 Longley Lane, Reno, NV 89511  Notary Public irrand for said county and state My commission expires: \( \sum 19/2020  *Owner refers to the following: (Please mark appropriate box.)  Owner Corporate Officer/Partner (Provide copy of record document indicating authority to sign.)  Power of Attorney (Provide copy of Power of Attorney.)	(A separate Affidavit must be provided by each property owner named in the title report.)
TED S. BROWN Notary Public - State of Nevada Appointment Recorded in Weshoe County No: 9-388522 - Expires January 18, 2020  Address 5588 Longley Lane, Reno, NV 89511  Subscribed and sworn to before me this Address 5588 Longley Lane, Reno, NV 89511  Notary Public irr and for said county and state My commission expires: \( \sqrt{19/2020} \)  *Owner refers to the following: (Please mark appropriate box.)  Owner Corporate Officer/Partner (Provide copy of record document indicating authority to sign.)  Power of Attorney (Provide copy of Power of Attorney.)	Assessor Parcel Number(s):044-320-48 and 162-010-31
Notary Public irr and for said county and state  My commission expires: \( \sqrt{19/2020} \)  *Owner refers to the following: (Please mark appropriate box.)  \( \text{Owner} \)  Corporate Officer/Partner (Provide copy of record document indicating authority to sign.)  \( \text{Power of Attorney} \)  Power of Attorney (Provide copy of Power of Attorney.)	TED S. BROWN Notary Public - State of Nevada Appointment Recorded in Washoe County No: 9-38852-2 - Expires January 19, 2020
My commission expires: \( \sum \frac{19}{2020} \) *Owner refers to the following: (Please mark appropriate box.)  \( \sum \text{Owner} \)  \( \text{Owner} \)  Corporate Officer/Partner (Provide copy of record document indicating authority to sign.)  \( \sum \text{Power of Attorney (Provide copy of Power of Attorney.)} \)	
<ul> <li>Owner</li> <li>Corporate Officer/Partner (Provide copy of record document indicating authority to sign.)</li> <li>Power of Attorney (Provide copy of Power of Attorney.)</li> </ul>	,
Corporate Officer/Partner (Provide copy of record document indicating authority to sign.)  Power of Attorney (Provide copy of Power of Attorney.)	
☐ Power of Attorney (Provide copy of Power of Attorney.)	
= 0 miles / gent (i Tovide notalized letter from property owner giving legal authority to agent.)	
<ul> <li>Property Agent (Provide copy of record document indicating authority to sign.)</li> </ul>	
Letter from Government Agency with Stewardship	

#### CERTIFICATE OF ASSISTANT SECRETARY

The undersigned hereby certifies as follows:

- 1. She is a duly elected, qualified and acting Assistant Secretary of D.R. Horton, Inc., a Delaware corporation (the "Company"), is familiar with the facts herein certified and is duly authorized to certify the same.
- 2. The following is a true, correct and complete copy of resolutions related to the subject matter as adopted by the Consent of Executive Committee of the Board of Directors of the Company dated August 25, 2017 (the "Resolutions"). The Resolutions have not been amended, rescinded or modified and remain in full force and effect as of the date hereof.

#### **Election of Assistant Secretary**

**RESOLVED**, that Tom Warley is hereby elected to the office of Assistant Secretary (the "Assistant Secretary") of the Company in the Company's Las Vegas Division (the "Division"), to serve until the next annual meeting of the directors of the Company and until his successor is duly elected and qualified or until his earlier death, resignation or removal.

RESOLVED FURTHER, that the Assistant Secretary is hereby authorized and empowered, in the Reno area (the "Area") of the Division and in the name and on behalf of (i) the Company, (ii) any partnership of which the Company is a general partner, manager or agent, and (iii) any limited liability company of which the Company is a member, manager or agent (collectively, the "Entities") to sign, modify and terminate, from time to time as he deems it to be in the best interest of the Entities, homeowner association documents, CC&Rs, subdivision agreements, utility agreements, condominium plans, all agency applications relating to development, construction contracts, purchase orders, consultant agreements, final maps, permits, engineering agreements and other similar or equivalent agreements or documents for the Area relating to the business of the Entities.

IN WITNESS WHEREOF, the undersigned has signed on the 11th day of September. 2017.

Ashley Dagley

**Assistant Secretary** 

# **Special Use Permit Application Supplemental Information**

(All required information may be separately attached)

Chapter 110 of the Washoe County Code is commonly known as the Development Code. Specific references to special use permits may be found in Article 810, Special Use Permits.

1. What is the type of project being requested?

	s not a project per se. It is to build permanent detention ponds on a nitigate and improve a possible flooding issue.
What currently permit?	developed portions of the property or existing structures are going to be used with thi
used with th	developed portion of the property. Also, there are no structures being is request. It is a vacant parcel that is conveniently located next to a developed to accommodate the flood improvement concept.
paroor born,	developed to decemmedate the need improvement concept.

	What improvements (e.g. new structures, roadway improvements, utilities, sanitation, water supply, drainage, parking, signs, etc.) will have to be constructed or installed and what is the projected time frame for the completion of each?
	The improvements will be a concrete swale and two detention basins and possibly mass grading the site. These will total about 1.6 acres in surface area improvements for the ponds and excavation of about 28,000 yds of dirt to create the ponds, the rest is site grading. The finished product of the ponds will be rock rip-rap slopes for stabilization and seed re-veg at the bottom of the pond. The timing will be concurrent with the site development improvements planned for the Autumn Wood project site.
4.	What is the intended phasing schedule for the construction and completion of the project?
	There is only one phase for the project. it is expected to be completed in less than 1 year.
5.	What physical characteristics of your location and/or premises are especially suited to deal with the impacts and the intensity of your proposed use?
	The physical characteristics of the site are uniquely and ideally suited to deal with proposed use. Two things that must be present to make the project work are proximity to the Autumn Wood site and being adjacent to the Whites Creek which is the subject water course related to the request.

What are the anticipated beneficial aspects or effects your project will have on adjacent properties and the community?
The biggest benefit and entire purpose of the request to to mitigate flood potential of the surrounding properties. Those include the Autumn Wood site and the parcels on the east side of Jeppson Lane. The concept is to cut off and capture flood water into the improved detention areas that would otherwise flood those properties.
What will you do to minimize the anticipated negative impacts or effect your project will have on adjacent properties?
There are NO negative impacts of the project anticipated on adjacent properties. This will provide benefit outside of the project area. If there is any concern about negative impacts, it would be the appearance of detentions areas which are not as natural as unimproved land.

Please describe operational parameters and/or voluntary conditions of approval to be imposed on the project special use permit to address community impacts:
Operational parameters will include a responsibility to maintain the channel and detention area by private property owners in the form of an HOA. The Home builder will self impose a condition of approval to meet this responsibility.
How many improved parking spaces, both on-site and off-site, are available or will be provided? (Please indicate on site plan.)
There will not be any parking on or off site associated with this request.

10.	What types of landscaping (e.g. shrubs, trees, fencing, painting scheme, etc.) are proposed? (Please indicate location on site plan.)
	There is no landscaping proposed with the SUP request other than reveg of the bottom of the detention basins. The reveg is for dust control. Permanent landscaping such as trees and shrubs is not appropriate for this application as they could disrupt the flow of water and defeat the purpose of the SUP.
11.	What type of signs and lighting will be provided? On a separate sheet, show a depiction (height, width, construction materials, colors, illumination methods, lighting intensity, base landscaping, etc.) of each sign and the typical lighting standards. (Please indicate location of signs and lights on site plan.)
	There is no signage or lighting being proposed.
12.	Are there any restrictive covenants, recorded conditions, or deed restrictions (CC&Rs) that apply to the area subject to the special use permit request? (If so, please attach a copy.)
	Yes   No

#### 13. Utilities:

a. Sewer Service	N/A
b. Electrical Service	N/A
c. Telephone Service	N/A
d. LPG or Natural Gas Service	N/A
e. Solid Waste Disposal Service	N/A
f. Cable Television Service	N/A
g. Water Service	N/A

For most uses, the Washoe County Code, Chapter 110, Article 422, Water and Sewer Resource Requirements, requires the dedication of water rights to Washoe County. Please indicate the type and quantity of water rights you have available should dedication be required:

h. Permit #	N/A	acre-feet per year	
i. Certificate #	N/A	acre-feet per year	
j. Surface Claim #	N/A	acre-feet per year	
k. Other #	N/A	acre-feet per year	

I. Title of those rights (as filed with the State Engineer in the Division of Water Resources of the Department of Conservation and Natural Resources):

Not applicable					

14. Community Services (provided and nearest facility):

a. Fire Station	TM Fire Station #14
b. Health Care Facility	Renown Medical Group in Towne Center - Damonte Ranch Parkway
c. Elementary School	Elizabeth Lenz
d. Middle School	Picollo MS
e. High School	Galena HS
f. Parks	Ellen's Park of Creek Crest
g. Library	S Valleys Library
h. Citifare Bus Stop	On S Virginia at Damonte Ranch Parkway

# Special Use Permit Application for Grading Supplemental Information

(All required information may be separately attached)

Chapter 110 of the Washoe County Code is commonly known as the Development Code. Specific references to special use permits may be found in Article 810, Special Use Permits. Article 438, Grading, and Article 418, Significant Hydrologic Resources, are the ordinances specifically involved in this request.

1. What is the purpose of the grading?

The SUP is needed to provide a permanent solution to the drainage situation for both parcels. The SUP is triggered because the detention area is:

- a) Grading on a 5.83-acre site (SUP trigger is 1+ acre); and
- b) Excavation of the detention area is a total of 28,000 yds3 (SUP trigger is 5,000 yds)

The basic intent for this SUP is to create a way to cut-off and capture the flood waters from a major storm event that will otherwise sheet flow over the Autumn Wood project area. The proposed cut-off channel (see Figure 2) is a small concrete channel that diverts the water toward the proposed detention ponds. The need for this cut-off concept is because a branch of White Creek is not able to contain all of the water within the creek during a major storm event (100 year).

2. How many cubic yards of material are you proposing to excavate on site?

28,000 yds +/-

3. How many square feet of surface of the property are you disturbing?

For purposes of the SUP, the 5.83 acre site. The graded area may be much less but the owner needs the ability to mass grade

4. How many cubic yards of material are you exporting or importing? If none, how are you managing to balance the work on-site?

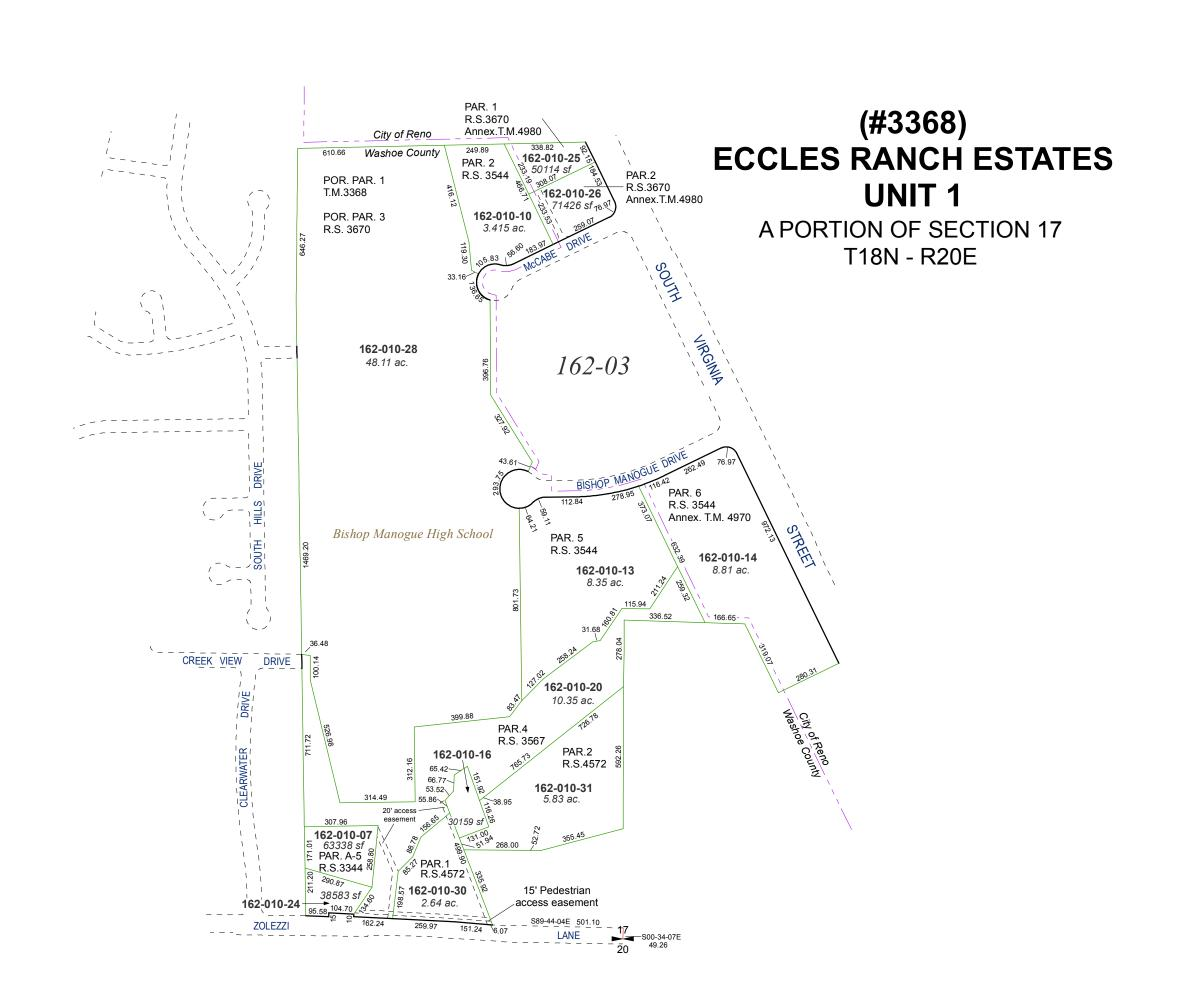
All of material is being used on the adjacent parcel and there is no export to an off-site property.

5.	Is it possible to develop your property without surpassing the grading thresholds requiring a Special Use Permit? (Explain fully your answer.)			
	This volume is entirely a function of the hydrology analysis to protect the properties from flooding in a major flood event. It is a calculated area and volume that is fairly precise given the flood criteria being used. There is no other way to create the detention areas without triggering the SUP thresholds.			
6.	Has any portion of the grading shown on the plan been done previously? (If yes, explain the circumstances, the year the work was done, and who completed the work.)			
	None. This is all new.			
7.	Have you shown all areas on your site plan that are proposed to be disturbed by grading? (If no, explain fully your answer.)			
	Yes, please see the civil sheets, particularly the site and grading plan.			

	Can the disturbed area be seen from off-site? If yes, from which directions, and which properties or roadways?
	Not readily apparent given the grades in the area are reasonably flat. The grading will result in a minor depression.
	Could neighboring properties also be served by the proposed access/grading requested (i.e. if you are creating a driveway, would it be used for access to additional neighboring properties)?
	There is not relationship to neighboring properties as it relates to this question. The questions assumes grading for a road or driveway which does not apply in this case.
	What is the slope (Horizontal/Vertical) of the cut and fill areas proposed to be? What methods will be used to prevent erosion until the revegetation is established?
	The slope is 3:1 for the detention ponds. Those slopes will be treated with rock rip-rap for stabilization or an acceptable means based on accepted industry standards and county approval. The bottom of the basins will be treated with seed mix to reveg those areas.
11.	Are you planning any berms?
	☐ Yes ☐ No If yes, how tall is the berm at its highest?

	If your property slopes and you are leveling a pad for a building, are retaining walls going to be required? If so, how high will the walls be and what is their construction (i.e. rockery, concrete, timber, manufactured block)?
	The property has minor slope of about 3% across the site. There are no retaining walls going to be required.
13.	What are you proposing for visual mitigation of the work?
	There is no mitigation needed for this work other than the reveg
	Will the grading proposed require removal of any trees? If so, what species, how many and of what size?
	There are several trees to be removed for the detention area improvements. The quantity in a precise number is to be determined

intend to broadcast? Will you use mulch and, if so, what type?		
	Reveg is a typical seed mix for the bottom of the pond areas. We will agree to an industry application rate in terms of lbs/acre. Mulch is not appropriate for this application.	
16	How are you providing temporary irrigation to the disturbed area?	
10.		
	There is no temporary irrigation planned or needed for for the pond areas.	
17.	Have you reviewed the revegetation plan with the Washoe Storey Conservation District? If yes, have you incorporated their suggestions?	
	We have not but will do so in due course of review of this SUP application.	
18.	Are there any restrictive covenants, recorded conditions, or deed restrictions (CC&Rs) that may prohibit the requested grading?	
	■ Yes □ No If yes, please attach a copy.	



Assessor's Map Number

162-01

STATE OF NEVADA

#### WASHOE COUNTY ASSESSOR'S OFFICE

Joshua G. Wilson, Assessor

1001 East Ninth Street Building D Reno, Nevada 89512 (775) 328-2231



0 50 100 200 300 400

1 inch = 400 feet







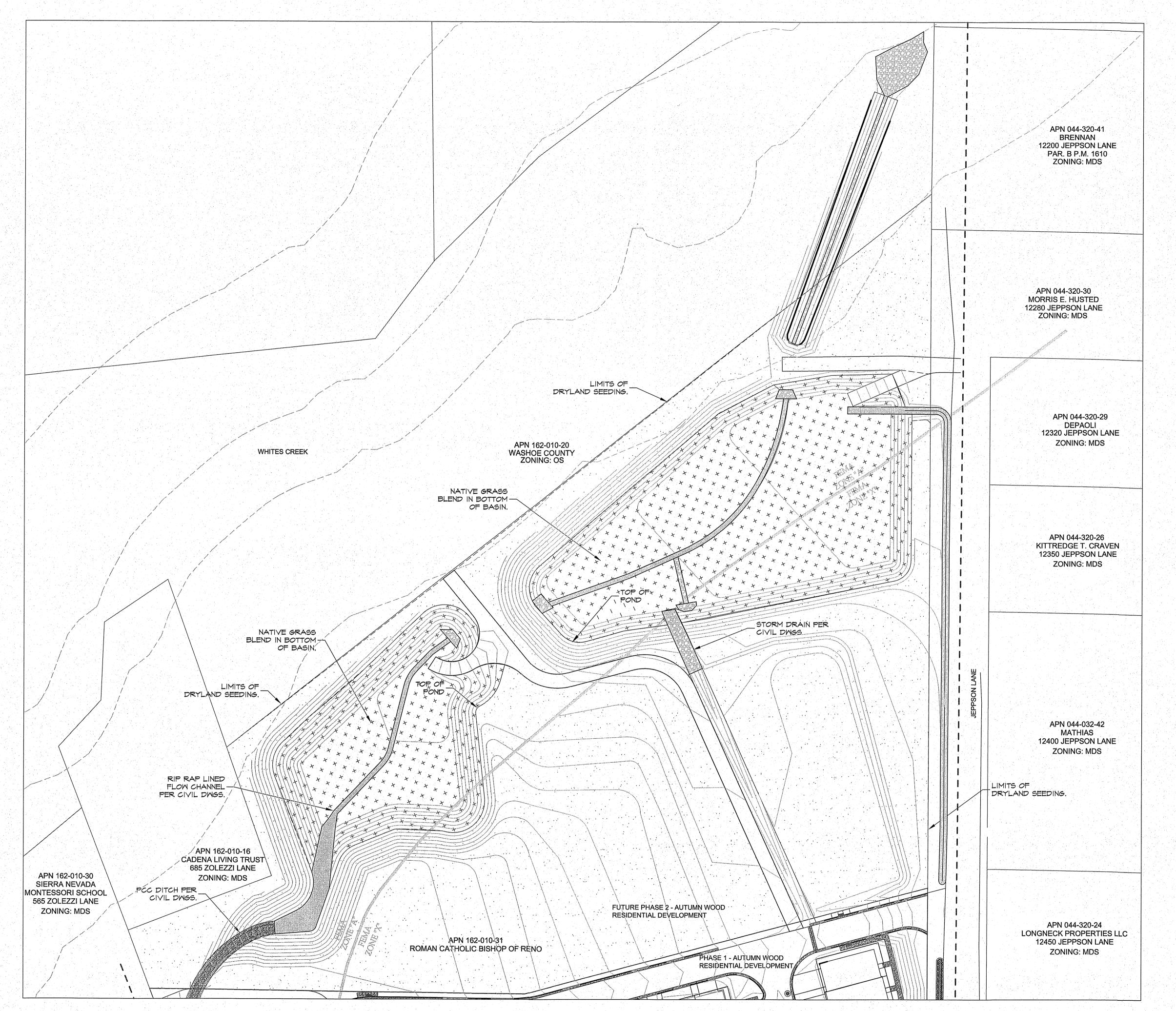
created by: CFB 3/28/2011

last updated: NLH 7/15/11

area previously shown on map(s)

044-3

NOTE: This map was prepared for the use of the Washoe County Assessor for assessment and illustrative purposes only. It does not represent a survey of the premises. No liability is assumed as to the sufficiency or accuracy of the data delineated hereon.



### LANDSCAPE DATA

SITE AREA: 5.83 ACRES, 253,955 SQ FT ZONING: MEDIUM DENSITY SUBURBAN

PROPOSED DRYLAND SEEDING AREA: 169,659 SQ FT, 3.9 ACRES PROPOSED NATIVE GRASS SEEDING AREA: 45,401 SQ FT, I ACRE

### **EROSION CONTROL LEGEND**

TREATMENT TYPES

Wildflower mix dryland

NATIVE GRASS BLEND - COMSTOCK SEED (OAE)

DRYLAND SEED MIX - COMSTOCK SEED (OAE)

#### NATIVE GRASSES - (NON-IRRIGATED) SEED BLEND PLS #/ACRE Grasses Bluegrass sandberg comme 1.00 Fescue sheep covar 3.00 Ryegrass annual gulf Squirreltall toe jam 5.00 1.00 Wheatgrass streambank 5.00 Mheatgrass crested norda Wildrye Basin Magnar 5.00 2.00

Total PLS #/acre:

1.00

SEED AVAILABLE FROM COMSTOCK SEED, MINDEN NY

### DRYLAND (NON-IRRIGATED) SEED BLEND

SPECIES	PLS #/ACRE
Grasses	그 보다를 되었다. 이 사람들의 사이라는 나는 것도 하다.
Wheatgrass streambank	4.00
Bluegrass sandberg Wildrye Great Basin	3.00 2.00
Fescue sheep	3.00
Indian ricegrass	5.00 Harris Harris
스타를 보고 있다고 하고 하고 하는 다른 사람들이 하고 있다.	그 이번 살림 불과 사사는 전 모든 다리 본 에 본이다.
Shrubs	
Sagebrush Myoming	
Rabbitbrush rubber Saltbush fourwing	.50 2.00
Mormon tea Green	50
Bitterbrush	
Spiny hopsage	
Desert Peach	
Flowers	그 사람들 사람들이 그런 그랑 그렇게 되고 있다.
Dryland aggressive blend Nurse crop	보고 있는 사람 <b>2.00</b> 호텔 보고 있다.
Ryegrass annual	6.00

SEED AVAILABLE FROM COMSTOCK SEED, MINDEN NV

# **EROSION CONTROL SPECIFICATIONS**

Total PLS #/acre:

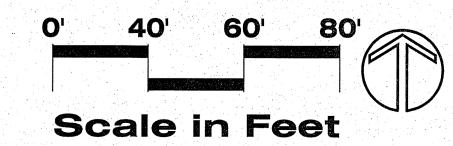
- WHERE POSSIBLE, STRIP & STOCKPILE EXISTING 6" OF NATIVE SITE TOPSOIL. CONTRACTOR SHALL PROVIDE DUST CONTROL FOR STOCKPILED TOPSOIL AS REQUIRED BY REGULATORY AGENCIES.
- 2. FOLLOWING COMPLETION OF ROUGH GRADING RE-APPLY A MINIMUM OF 6" OF STOCKPILED TOPSOIL (IF AVAILABLE) TO TREATMENT AREAS. TOPSOIL SHALL CONSIST OF NATURAL SURFACE SOIL, FRIABLE, AND LOAMY IN CHARACTER. TOPSOIL SHALL BE FREE OF LARGE BRUSH OR STUMPS, OBJECTIONABLE WEEDS, LARGE STONES OR ROCKS (EXCEPT AS DEPICTED ON PLANS) AND SUBSTANCES TOXIC TO PLANTS.
- 3. SCARIFY PLACED TOPSOIL TO CREATE FRIABLE CONDITIONS, EVENLY BLENDING PLACED TOPSOIL WITH TOP 6" OF SUBGRADE SOIL MATERIAL.
- 4. SEEDING IS RECOMMENDED TO TAKE PLACE IN THE FALL TO ALLOW WINTER MOISTURE TO GERMINATE SEEDS. SEED BLENDS MAY BE APPLIED IN HYDROSEED SLURRY. THE APPLICATION RATE (LBS PER ACRE) IN THE FALL SHALL BE APPLIED AT A MINIMUM RATE OF 32 PLS LBS/ACRE.
- 5. SEEDING IN THE SUMMER SHALL BE APPLIED AT 125% OF THE FALL APPLICATION RATE, IMMEDIATELY FOLLOWED BY A TACKIFIER APPLICATION USING 150% OF THE MANUFACTURER'S RECOMMENDED
- 6. FOLLOWING SEEDING, APPLY HYDRO-SLURRY MIX OVER SEEDED SLOPE PER MFG'S SPECIFICATIONS. SLURRY SHALL CONSIST OF THE FOLLOWING:

FERTILIZER: 0-10-10 @ 200 LBS/ACRE TACKIFIER: M-BINDER @ 60 LBS/ACRE MULCH: FIBER MULCH @ 1,650 LBS/ACRE SEED: REVEGETATION SEED BLEND

- 7. CONTRACTOR SHALL MAINTAIN SEEDING UNTIL ESTABLISHED. REPAIR ANY SURFACE EROSION/RILLING UPON DISCOVERY.
- 8. COVERAGE REQUIREMENT: NON-IRRIGATED SEEDING RELIES ON NATURAL PRECIPITATION. ADDITIONAL ANNUAL SEEDING APPLICATIONS (INCLUDING APPROPRIATE TACKIFIER TREATMENTS) MAY BE REQUIRED TO INSURE SUCCESSFUL GERMINATION AND ESTABLISHMENT. FURTHER APPLICATIONS WILL BE REQUIRED UNTIL COVERAGE REQUIREMENTS (CONSISTENT WITH NON-DISTURBED NATURAL CONDITIONS) ARE ACHIEVED AND ACCEPTED BY THE REVIEW AGENCY.

### MAINTENANCE

THE CONTRACTOR SHALL CONDUCT WEED ABATEMENT AND VEGETATION ENHANCEMENT WORK FOR UP TO ONE YEAR FOLLOWING COMPLETION OF SEEDING WORK. THIS MAY INCLUDE THE CONTROL OF WEEDS BEFORE THEY FLOWER OR SET SEED, WITH THE USE OF WEED EATERS OR OTHER APPROVED EQUIPMENT THAT DOES NOT DAMAGE EMERGING AND DESIRABLE SEEDLINGS. IT MAY INCLUDE THE PERIODIC APPLICATION OF APPROVED HERBICIDES. MAINTENANCE WORK MAY ALSO INCLUDE RE-SEEDING AND RE-MULCHING OF REVEGETATED AREAS UP TO ONE YEAR FOLLOWING COMPLETION OF THE REVEGETATION WORK.



Student State of the state of t

5 0

0

Revision Date

* 901 111000			,

LA No: 155-535-11-17 Designed: KRD

Drawn: LA Checked: DD

Date: 04/16/18

Sheet

OWNER

ROMAN CATHOLIC BISHOP OF RENO 290 S. ARLINGTON AVE **RENO, NV 89501** (775) 326-9410

# GRADING SPECIAL USE PERMIT PLANS APN 162-010-31

# DEVELOPER

WASHOE CO.

D.R. HORTON 5588 LONGLEY LANE **RENO, NV 89511** (775) 683-9030

# BASIS OF BEARINGS

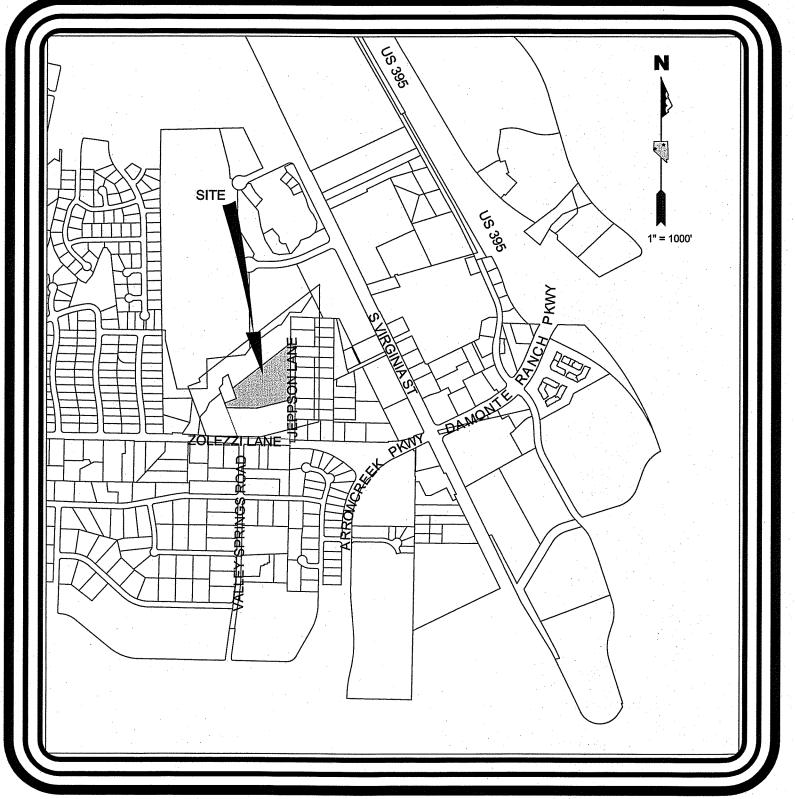
NORTH AMERICAN DATUM OF 1983 (NAD83), NEVADA STATE PLANE COORDINATE SYSTEM, WEST ZONE AND USING A COMBINED GRID-TO-GROUND SCALE FACTOR OF 1.000197939 TO SCALE THE STATE PLANE GRID COORDINATES TO GROUND. GROUND COORDINATES AT THIS SITE ARE 0.16 FOOT GREATER IN NORTHING AND 0.14 LESSER IN EASTING THAN COORDINATES DETERMINED USING THE WASHOE COUNTY PUBLISHED NAD83/94 LATITUDE AND LONGITUDE OF 39°25'17.995250" NORTH AND 119° 45' 12.030210" WEST FOR REGIONAL GPS CORS "WSZOLEZZI" (WASHOE COUNTY IDENTIFIER S62SM01279).

# BASIS OF ELEVATION

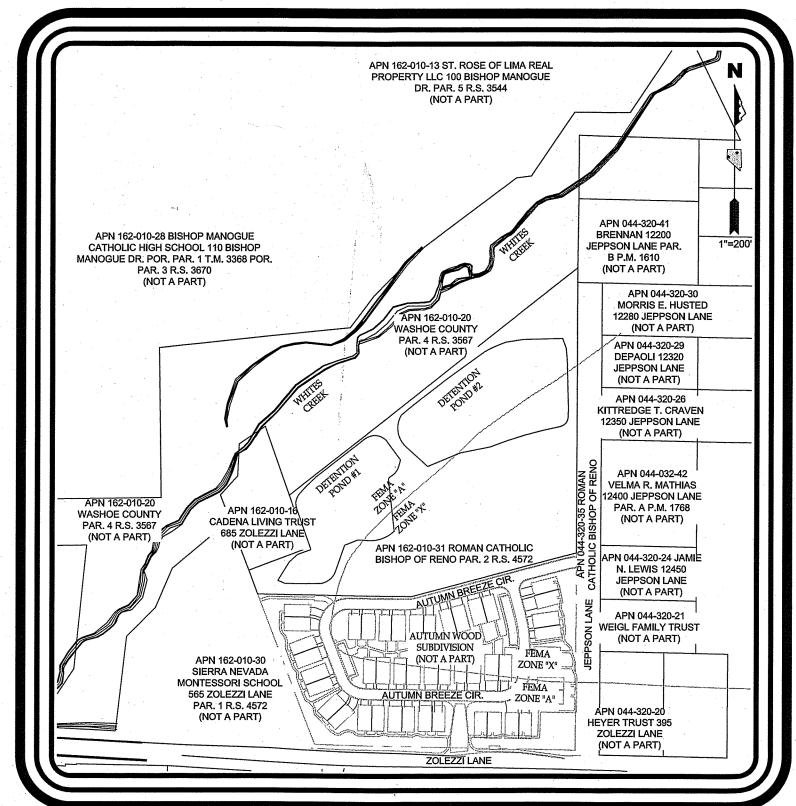
NORTH AMERICAN VERTICAL DATUM OF 1988 (NAVD88) AND HOLDING THE CITY OF RENO MARCH 2017 PUBLISHED ELEVATION OF 4513.49 FEET FOR CITY OF RENO BENCHMARK 2308, A 1 1/2 INCH STEEL CAP IN THE TOP OF THE CURB, NEAR THE SOUTHERLY CURB RETURN ON SOUTH VIRGINIA STREET AT THE SOUTHWEST OF THE INTERSECTION WITH HOLCOMB LANE


# **ABBREVIATIONS**

```
ASPHALTIC CONCRETE
                AGGREGATE
                BEGIN CURVE
                BOTTOM OF FOOTING
                BEGIN VERTICAL CURVE
                BOTTOM OF WALL
                CLUSTER BOX UNIT
                CENTERLINE
                CONCRETE
                CONSTRUCT
ELEV.
                ELEVATION
               END OF CURVE
                END OF VERTICAL CURVE
                EXISTING
               EDGE OF PAVEMENT
                FINISHED FLOOR
                FRONT FACE OF CURB
               FINISHED GRADE
                FLOW LINE
                FLANGE
                GRADE BREAK
               LINEAR FEET
                LOW POINT
                MANHOLF
                PAD ELEVATION
                POLYVINYL CHLORIDE PIPE
                PUSH ON
                PUBLIC UTILITY EASEMENT
                10-YEAR STORM FLOW
                100-YEAR STORM FLOW
               RADIUS
                REINFORCED CONCRETE PIPE
                RADIUS POINT
                RIGHT OF WAY
                SANITARY SEWER
                SIDEWALK
               STATION
                STORM DRAIN
                TOP OF BACK OF CURB
               VERTICAL CURVE
                VERTICAL POINT OF INTERSECTION
               CURVE DELTA
```



**VICINITY MAP** 





# NEVADA

# SITE DATA

APN: ADDRESS: 162-010-31 AREA: **5.31 ACRES** MEDIUM DENSITY SUBURBAN (MDS) **ZONING:** MASTER PLAN: SUBURBAN RESIDENTAL SOUTHWEST TRUCKEE MEADOWS AREA PLAN:

# SHEET INDEX


C-1	TITLE SHEET
C-2	EXISTING CONDITIONS
C-3	SITE AND GRADING PLAN
C-4	CROSS SECTIONS

# SPECIFICATIONS

ALL CONSTRUCTION SHALL CONFORM TO THE LATEST EDITION OF THE STANDARD SPECIFICATIONS FOR PUBLIC WORKS CONSTRUCTION SPONSORED AND DISTRIBUTED BY RENO, SPARKS, AND WASHOE COUNTY, AS WELL AS TO THE RECOMMENDATIONS ESTABLISHED BY THE SOILS INVESTIGATION OF THIS SITE DATED JANUARY 4, 2007, AND THE GEOTECHNICAL DESIGN UPDATE REPORTS DATED JUNE 19, 2017 AND OCTOBER 04, 2017.

# **ENGINEER'S STATEMENT**

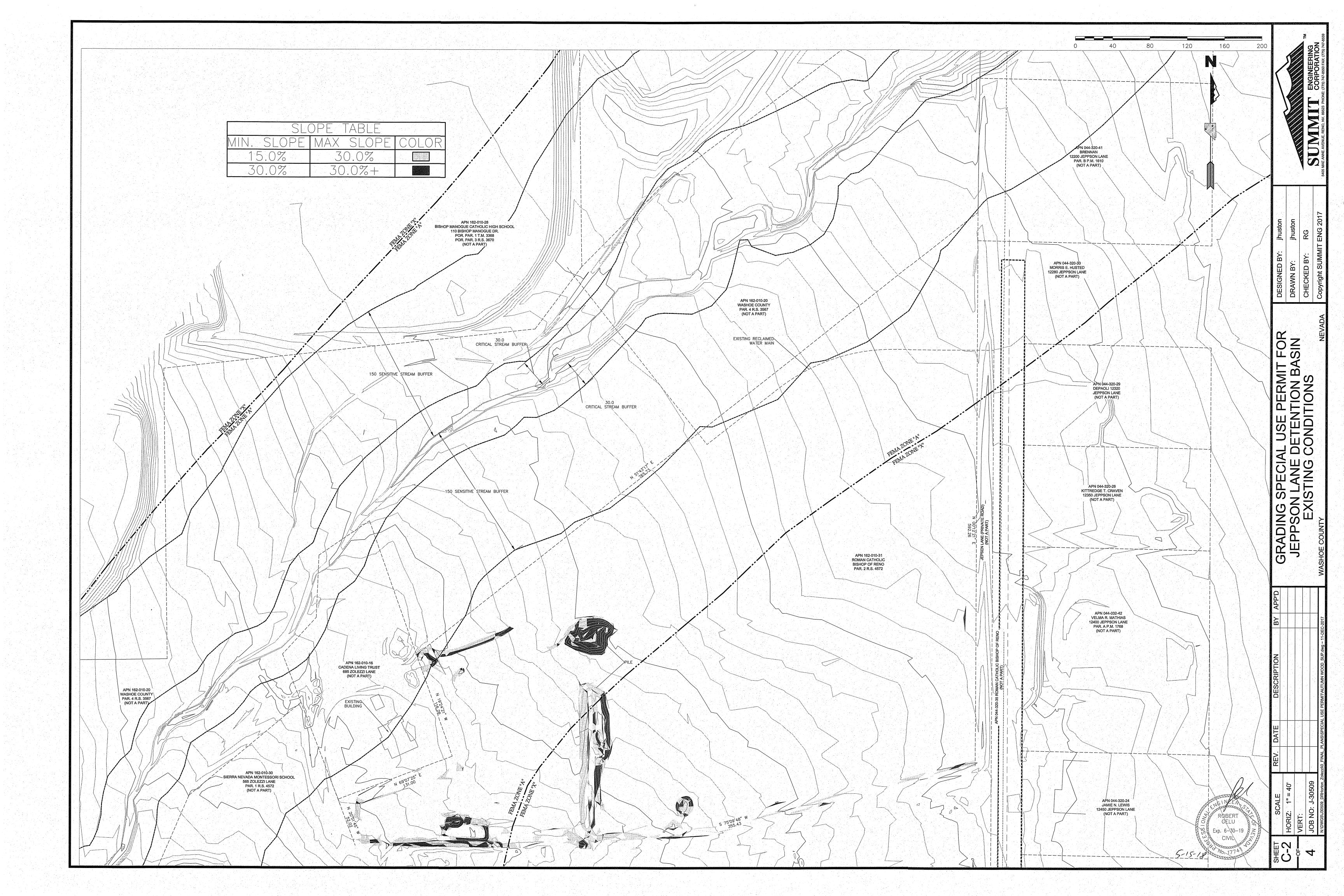
THESE PLANS (SHEETS C-1 OF 4 AND C-4 OF 4 HAVE BEEN PREPARED IN ACCORDANCE WITH ACCEPTED ENGINEERING PROCEDURES AND GUIDELINES, AND ARE IN SUBSTANTIAL COMPLIANCE WITH APPLICABLE STATUTES, LOCAL ORDINANCES. AND STATE AND LOCAL CODES. IN THE EVENT OF CONFLICT BETWEEN ANY PORTIONS OF THESE PLANS AND APPLICABLE CODES, THE CODES SHALL PREVAIL

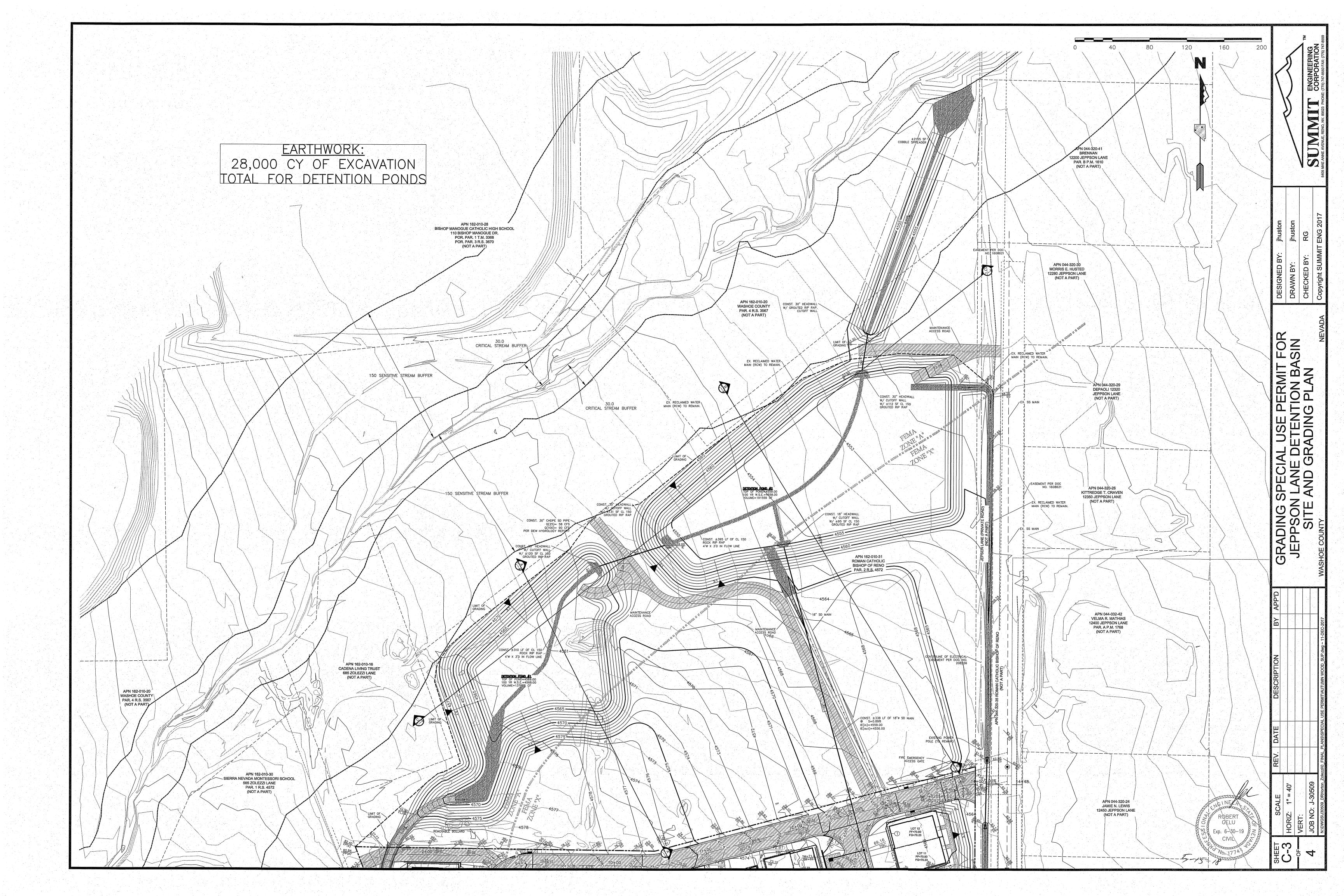


**ROBERT GELU** 

P.E. #17741

SITE MAP





EXISTING GROUND SLOPE VARIES

A'W X 3'D COBBLE STONE IN FL

VARIES VARIES VARIES

VARIES VARIES

VARIES VARIES

VARIES VARIES

VARIES VARIES

SECTION A—A'

DETENTION POND #1

EXISTING GROUND TOP OF POND = 4569.00

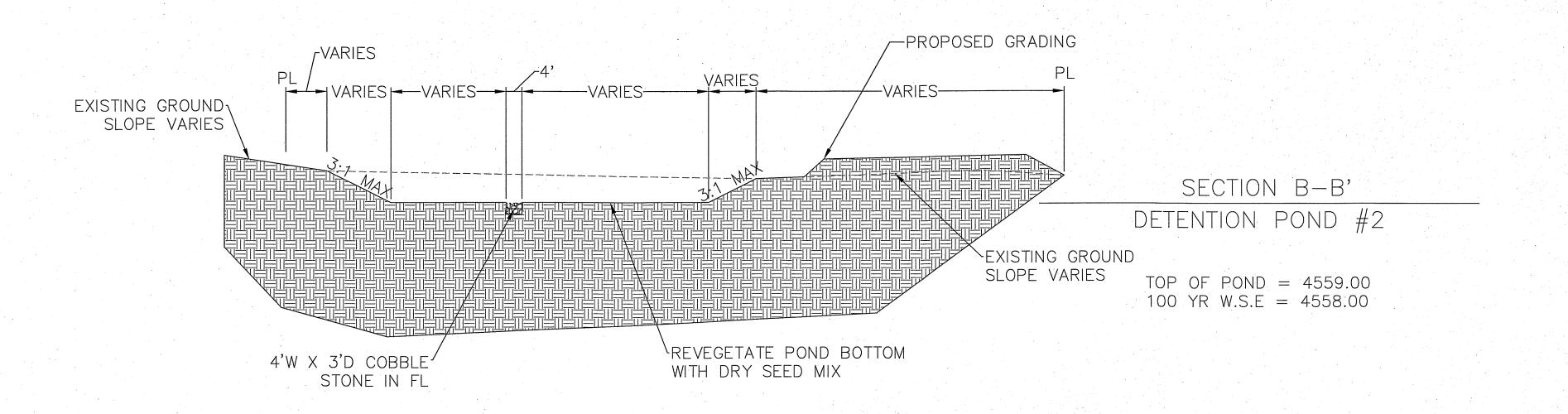
SLOPE VARIES 100 YR W.S.E = 4568.00

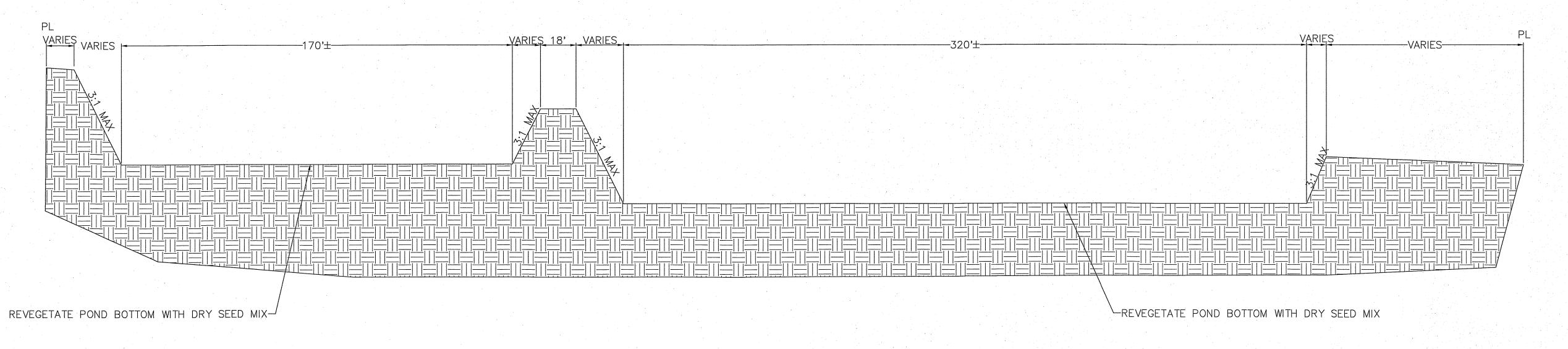
EXISTING GROUND

EXISTING GROUND

EXISTING GROUND

WITH DRY SEED MIX





SECTION C-C'
SECTION ACROSS BOTH PONDS

ROBERT GELU OF NO. 1774

NO. 1774

SCALE
ORIZ: VARIES
ERT:

DB NO: J-30509

SCALE

REV. DATE
DESCRIPTION
III DESC

GRADING SPECIAL USE PERMIT FOR JEPPSON LANE DETENTION BASIN CROSS SECTIONS

SUIMINITE ENGINEERING CORPORATION ARE ANNE AVENUE, RENO, NV. 89523 PHONE: (775) 747-8950 FAX: (775) 747